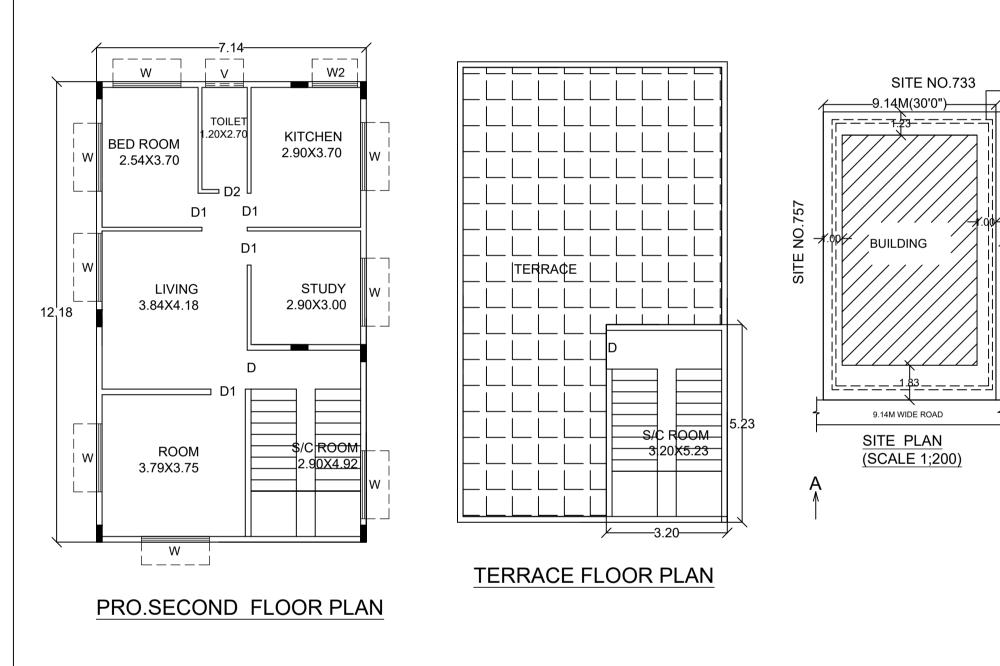
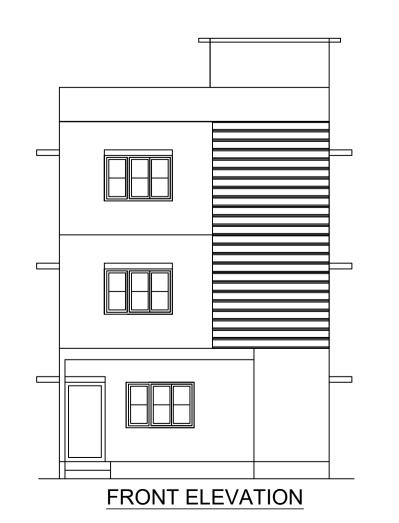
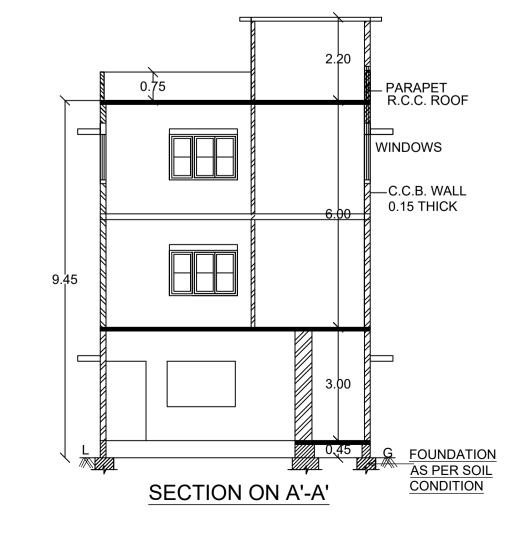


EX. GROUND FLOOR PLAN







Approval Condition:

to occupy the building.

TO BE DISMANTLED SHOWN IN YELLOW

0.30m 0.60

CROSS SECTION

OF RAIN WATER

HARVESTING

WELL(NOT TO SCALE)

¹6.00m

Coarse sand
20mm stone

40mm stone aggregate

This Plan Sanction is issued subject to the following conditions:

The debris shall be removed and transported to near by dumping yard.

1. The sanction is accorded for. a). Consisting of 'Block - A (A) Wing - A-1 (A) Consisting of GF+2UF'. 2. The sanction is accorded for Plotted Resi development A (A) only. The use of the building shall not

deviate to any other use. 3.Car Parking reserved in the plan should not be converted for any other purpose. 4. Development charges towards increasing the capacity of water supply, sanitary and power main

has to be paid to BWSSB and BESCOM if any. 5. Necessary ducts for running telephone cables, cubicles at ground level for postal services & space for dumping garbage within the premises shall be provided

6. The applicant shall construct temporary toilets for the use of construction workers and it should be demolished after the construction. 7. The applicant shall INSURE all workmen involved in the construction work against any accident

/ untoward incidents arising during the time of construction. 8. The applicant shall not stock any building materials / debris on footpath or on roads or on drains.

9. The applicant / builder is prohibited from selling the setback area / open spaces and the common facility areas, which shall be accessible to all the tenants and occupants. 10. The applicant shall provide a space for locating the distribution transformers & associated equipment as per K.E.R.C (Es& D) code leaving 3.00 mts. from the building within the premises. 11. The applicant shall provide a separate room preferably 4.50 x 3.65 m in the basement for installation of telecom equipment and also to make provisions for telecom services as per Bye-law No.

12. The applicant shall maintain during construction such barricading as considered necessary to prevent dust, debris & other materials endangering the safety of people / structures etc. in & around the site.

13.Permission shall be obtained from forest department for cutting trees before the commencement of the work.

14.License and approved plans shall be posted in a conspicuous place of the licensed premises. The building license and the copies of sanctioned plans with specifications shall be mounted on a frame and displayed and they shall be made available during inspections. 15.If any owner / builder contravenes the provisions of Building Bye-laws and rules in force, the Architect / Engineer / Supervisor will be informed by the Authority in the first instance, warned in the second instance and cancel the registration if the same is repeated for the third time. 16. Technical personnel, applicant or owner as the case may be shall strictly adhere to the duties and responsibilities specified in Schedule - IV (Bye-law No. 3.6) under sub section IV-8 (e) to (k). 17. The building shall be constructed under the supervision of a registered structural engineer. 18.On completion of foundation or footings before erection of walls on the foundation and in the case of columnar structure before erecting the columns "COMMENCEMENT CERTIFICATE" shall be obtained. 19. Construction or reconstruction of the building should be completed before the expiry of five years from the date of issue of license & within one month after its completion shall apply for permission

21.Drinking water supplied by BWSSB should not be used for the construction activity of the

22. The applicant shall ensure that the Rain Water Harvesting Structures are provided & maintained in good repair for storage of water for non potable purposes or recharge of ground water at all times having a minimum total capacity mentioned in the Bye-law 32(a). 23. The building shall be designed and constructed adopting the norms prescribed in National

20. The building should not be occupied without obtaining "OCCUPANCY CERTIFICATE" from the

Building Code and in the "Criteria for earthquake resistant design of structures" bearing No. IS 1893-2002 published by the Bureau of Indian Standards making the building resistant to earthquake. 24. The applicant should provide solar water heaters as per table 17 of Bye-law No. 29 for the

25. Facilities for physically handicapped persons prescribed in schedule XI (Bye laws - 31) of Building bye-laws 2003 shall be ensured.

26. The applicant shall provide at least one common toilet in the ground floor for the use of the visitors / servants / drivers and security men and also entrance shall be approached through a ramp for the Physically Handicapped persons together with the stepped entry. 27. The Occupancy Certificate will be considered only after ensuring that the provisions of conditions vide SI. No. 23, 24, 25 & 26 are provided in the building.

construction and that the construction activities shall stop before 10.00 PM and shall not resume the work earlier than 7.00 AM to avoid hindrance during late hours and early morning hours. 29. Garbage originating from Apartments / Commercial buildings shall be segregated into organic and

28. The applicant shall ensure that no inconvenience is caused to the neighbors in the vicinity of

inorganic waste and should be processed in the Recycling processing unit ---- k.g capacity installed at site for its re-use / disposal (Applicable for Residential units of 20 and above and 2000 Sqm and above built up area for Commercial building). 30. The structures with basement/s shall be designed for structural stability and safety to ensure for soil stabilization during the course of excavation for basement/s with safe design for retaining walls and super structure for the safety of the structure as well as neighboring property, public roads and

Proposed

Built Up Sq.mt.)

(Sq.mt.) (Sq.mt.) StairCase Parking

Area (Sq.mt.)

50 - 225

103.70

Plotted Resi

development

Residential

16.73

86.97

Existing Proposed
Built Up Built Up

(Sq.mt.) (Sq.mt.)

0.00

0.00

86.97 86.97 0.00

277.64 131.10 103.70

103.70 52.51 35.64

UnitBUA Type | Entity Type | UnitBUA Area | Carpet Area | No. of Rooms

115.21

0.00

70.96

186.17

Deductions (Area in Sq.mt.) Existing FAR Area

52.51 35.64

Block SubUse

Deductions (Area in Existing

StairCase Parking

14.29 0.00

7.20 35.64

277.64 131.10 103.70 52.51 35.64 116.81 72.68 189.49

52.51 35.64 116.81

14.29

(Sq.mt.)

116.81

116.81

Reqd. Prop. Reqd./Unit Reqd.

Block Structure

Bldg upto 11.5 mt. Ht.

FAR Area

72.68

(Sq.mt.)

FAR Area

0.00 72.68

72.68 189.49

(Sq.mt.)

70.96

(Sq.mt.)

Resi.

72.68

72.68

(Sq.mt.)

Block Land Use

Tnmt (No.)

Category

UnitBUA Table for Block :A (A)

SPLIT

SPLIT

(Sq.mt.)

Required Parking(Table 7a)

Residential

Up Area

86.97

Total :

Block USE/SUBUSE Details

GROUND FLOOR PLAN FIRST FLOOR

PLAN SECOND FLOOR PLAN Total:

FAR &Tenement Details

Same Bldg

Block :A (A)

Floor Name

Floor First Floor

Number of

Blocks

31. Sufficient two wheeler parking shall be provided as per requirement. 32. Traffic Management Plan shall be obtained from Traffic Management Consultant for all high rise structures which shall be got approved from the Competent Authority if necessary. 33. The Owner / Association of high-rise building shall obtain clearance certificate from Karnataka Fire and Emergency Department every Two years with due inspection by the department regarding working condition of Fire Safety Measures installed. The certificate should be produced to the Corporation

and shall get the renewal of the permission issued once in Two years. 34. The Owner / Association of high-rise building shall get the building inspected by empaneled agencies of the Karnataka Fire and Emergency Department to ensure that the equipment's installed are in good and workable condition, and an affidavit to that effect shall be submitted to the

Corporation and Fire Force Department every year. 35. The Owner / Association of high-rise building shall obtain clearance certificate from the Electrical Inspectorate every Two years with due inspection by the Department regarding working condition of Electrical installation / Lifts etc., The certificate should be produced to the BBMP and shall get the renewal of the permission issued that once in Two years.

36. The Owner / Association of the high-rise building shall conduct two mock - trials in the building , one before the onset of summer and another during the summer and assure complete safety in respect of

37. The Builder / Contractor / Professional responsible for supervision of work shall not shall not materially and structurally deviate the construction from the sanctioned plan, without previous approval of the authority. They shall explain to the owner s about the risk involved in contravention of the provisions of the Act, Rules, Bye-laws, Zoning Regulations, Standing Orders and Policy Orders of the BBMP

38. The construction or reconstruction of a building shall be commenced within a period of two (2) years from date of issue of licence. Before the expiry of two years, the Owner / Developer shall give intimation to BBMP (Sanctioning Authority) of the intention to start work in the form prescribed in Schedule VI. Further, the Owner / Developer shall give intimation on completion of the foundation or footing of walls / columns of the foundation. Otherwise the plan sanction deemed cancelled. 39.In case of Development plan, Parks and Open Spaces area and Surface Parking area shall be earmarked and reserved as per Development Plan issued by the Bangalore Development Authority. 40.All other conditions and conditions mentioned in the work order issued by the Bangalore Development Authority while approving the Development Plan for the project should be strictly

adhered to 41. The Applicant / Owner / Developer shall abide by the collection of solid waste and its segregation as per solid waste management bye-law 2016.

42. The applicant/owner/developer shall abide by sustainable construction and demolition waste management as per solid waste management bye-law 2016.

43. The Applicant / Owners / Developers shall make necessary provision to charge electrical

44. The Applicant / Owner / Developer shall plant one tree for a) sites measuring 180 Sqm up to 240 Sqm b) minimum of two trees for sites measuring with more than 240 Sqm. c) One tree for every 240 Sq.m of the FAR area as part thereof in case of Apartment / group housing / multi-dwelling unit/development plan.

45.In case of any false information, misrepresentation of facts, or pending court cases, the plan sanction is deemed cancelled.

46. Also see, building licence for special conditions, if any. Special Condition as per Labour Department of Government of Karnataka vide ADDENDUM (Hosadaagi Hoodike) Letter No. LD/95/LET/2013, dated: 01-04-2013:

Registration of

Applicant / Builder / Owner / Contractor and the construction workers working in the construction site with the "Karnataka Building and Other Construction workers Welfare Board"should be strictly adhered to

2.The Applicant / Builder / Owner / Contractor should submit the Registration of establishment and list of construction workers engaged at the time of issue of Commencement Certificate. A copy of the same shall also be submitted to the concerned local Engineer in order to inspect the establishment and ensure the registration of establishment and workers working at construction site or work place. 3. The Applicant / Builder / Owner / Contractor shall also inform the changes if any of the list of

4.At any point of time No Applicant / Builder / Owner / Contractor shall engage a construction worker in his site or work place who is not registered with the "Karnataka Building and Other Construction workers Welfare Board".

1. Accommodation shall be provided for setting up of schools for imparting education to the children o f construction workers in the labour camps / construction sites. 2.List of children of workers shall be furnished by the builder / contractor to the Labour Department

which is mandatory. 3. Employment of child labour in the construction activities strictly prohibited 4. Obtaining NOC from the Labour Department before commencing the construction work is a must. 5.BBMP will not be responsible for any dispute that may arise in respect of property in question. 6.In case if the documents submitted in respect of property in question is found to be false or fabricated, the plan sanctioned stands cancelled automatically and legal action will be initiated.

Color Notes

COLOR INDEX

PLOT BOUNDARY ABUTTING ROAD PROPOSED WORK (COVERAGE AREA)

EXISTING (To be retained) EXISTING (To be demolished)

Parking Check (Table 7b)

Vehicle Type	Reqd.		Achieved		
	No.	Area (Sq.mt.)	No.	Area (Sq.mt.)	
Car	2	27.50	2	30.00	
Total Car	2	27.50	2	30.00	
TwoWheeler	-	13.75	0	0.00	
Other Parking	-	-	-	5.64	
Total		41.25	35.64		

SCHEDULE OF JOINERY:

	• •			
BLOCK NAME	NAME	LENGTH	HEIGHT	NOS
	D1	0.76	2.10	03
A (A)	D		2.10	09
A (A)	MD	1.06	2.10	01

COUEDINE OF JOINEDA

SCHEDULE OF JOINERY:					
BLOCK NAME	NAME	LENGTH	HEIGHT	NOS	
A (A)	V	1.20	2.10	03	
A (A)	W1	1.80	2.10	31	
A (A)	W1	2.50	2.40	02	

Note: Earlier plan sanction vide L.P No.

is deemed cancelled.

The modified plans are approved in accordance with the acceptance for approval by the Assistant director of town planning (YELAHANKA) on date: 26/11/2020 Vide lp number :

BBMP/Ad.Com./YLK/0473/20-2 subject to terms and conditions laid down along with this modified building plan approval.

This approval of Building plan/ Modified plan is valid for two years from the date of issue of plan and building licence by the competent authority.


YELAHANKA

AREA STATEMENT (BBMP)	VERSION NO.: 1.0.16	
	VERSION DATE: 10/11/2020	
PROJECT DETAIL:	•	
	Plot Use: Residential	
Inward_No: BBMP/Ad.Com./YLK/0473/20-21	Plot SubUse: Plotted Resi develop	pment
Application Type: Suvarna Parvangi	Land Use Zone: Residential (Mair	1)
Proposal Type: Building Permission	Plot/Sub Plot No.: 756	
Nature of Sanction: ADDITION OR EXTENSION	Khata No. (As per Khata Extract): 716/2396/756	
Location: RING-III	Locality / Street of the property: H M T LAYOUT,Narasipura Village, Yelahanka Hobli, Bangalore North Taluk	
Building Line Specified as per Z.R: NA		
Zone: Yelahanka		
Ward: Ward-009		
Planning District: 304-Byatarayanapua		
AREA DETAILS:	•	SQ.MT.
AREA OF PLOT (Minimum)	(A)	139.2
NET AREA OF PLOT	(A-Deductions)	139.2
COVERAGE CHECK		
Permissible Coverage area (75	5.00 %)	104.4
Proposed Coverage Area (62.43 %)		86.9
Achieved Net coverage area (62.43 %)	86.9
Balance coverage area left (12	2.56 %)	17.5
FAR CHECK		•
Permissible F.A.R. as per zoning regulation 2015 (1.75)		243.7
Additional F.A.R within Ring I and II (for amalgamated plot -)		0.0
Allowable TDR Area (60% of Perm.FAR)		0.0
Premium FAR for Plot within Impact Zone (-)		0.0
Total Perm. FAR area (1.75)		243.7
Residential FAR (38.36%)		72.6
Existing Residential FAR (61.64%)		116.8
Proposed FAR Area		189.4
Achieved Net FAR Area (1.36)		189.4
Balance FAR Area (0.39)		54.2
BUILT UP AREA CHECK		
Proposed BuiltUp Area		277.6
Existing BUA Area		131.1
Achieved BuiltUp Area		234.80

Approval Date: 11/26/2020 4:56:26 PM

Payment Details


F	Sr No.	Challan	Receipt	Amount (INR) Payment Mo	Amount (INR) Payment Mode	Transaction	Payment Date	Remark
		Number	Number		Tt) Taymont wodo	Number		
	1	BBMP/18604/CH/20-21	BBMP/18604/CH/20-21	22	Online	11605743475	11/14/2020	
	'	DDIVIP/10004/CH/20-21	DDIVIP/10004/GH/20-21	22	Online	11605743475	10:45:34 AM	-
		No.	Head			Amount (INR)	Remark	
		1	Scrutiny Fee			22	-	
•			•					



OWNER / GPA HOLDER'S SIGNATURE

OWNER'S ADDRESS WITH ID NUMBER & CONTACT NUMBER:

K NARAYANA RAO H M T LAYOUT, Narasipura Village, Yelahanka Hobli, Bangalore North Taluk



ARCHITECT/ENGINEER /SUPERVISOR 'S SIGNATURE KIRAN KUMAR DS No:338, Talakavery layout, Amruthahalli,

Bangalore-92, Mob:9538654099 e-4199/2016-17



PROJECT TITLE :

PLAN SHOWING THE PROPOSED SECOND FLOOR OVER EX.GROUND & FIRST FLOOR RESIDENTIAL BUILDING AT SITE NO:756,KATHA NO:716/2396/756,H M T LAYOUT,NARASIPURA VILLAGE,YELAHANKA HOBLI, WARD NO:09, BANGALORE.

DRAWING TITLE: 541554270-14-11-2020

10-36-00\$_\$30X50 2K W NARAYANA

RAO :: A (A) with GF+2UF

SHEET NO:

This is system generated report and does not require any signature.

ISO_full_bleed_A1_(841.00_x_594.00_MM)

Accuracy of Scrutiny Report and Drawing is subject to accuracy of end-user provided data, 3rd party software/hardware/services, etc. We are not liable for any damages which may arise from use, or inability to use the Application.